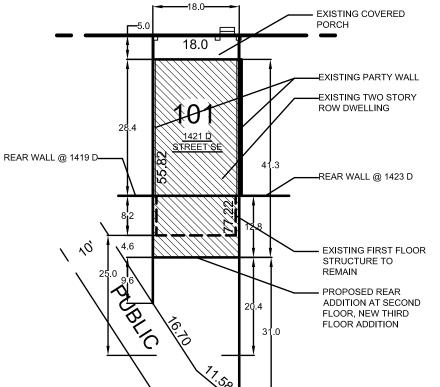
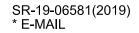
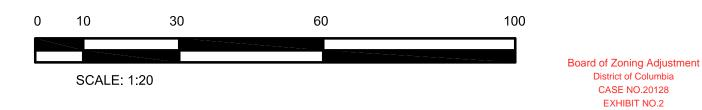
## DISTRICT OF COLUMBIA GOVERNMENT OFFICE OF THE SURVEYOR

Washington, D.C., July 11, 2019	have accurately and completely depicted	ch the Office of the Surveyor has drawn the dimensions of this lot, I ed and labeled the following: ents - including parking spaces, covered porches, decks and
Plat for Building Permit of: SQUARE 1062 LOT 101	retaining walls over four feet above gra as projections and improvements in pu	ade, and any existing face-on-line or party wall labeled as such, well blic space - with complete and accurate dimensions; xisting buildings duly labeled as such; all proposed buildings and
Scale: 1 inch = 20 feet	improvements - including parking spac grade, any existing face-on-line or part	y wall labeled as such, as well as projections and improvements in ed to satisfy pervious surface or green area ratio requirements - with
Recorded in Book 33 Page 1		conformity with the plans submitted with building permit
Receipt No. 19-06581 Drawn by: A.S.	3) any existing chimney or vent on an adjacent property that is located within 10 feet of this lot. I also hereby certify that:	
Furnished to: CASEY SMITH	1) my depiction on this plat, as detailed above, is accurate and complete as of the date of my signature hereon;	
	2) there is no elevation change exceeding ten feet measured between lot lines; or if so, this elevation change is depicted on a site plan submitted with the plans for this permit application;	
	3) I have/have not ( <i>circle one</i> ) filed a subdivision application with the Office of the Surveyor;	
<ul> <li>4) I have/have not (circle one) fil</li> <li>5) if there are changes to the lot a and plans as shown on this plat, t which I will depict all existing ar Zoning Administrator for review Plats issued by the Office of the Surveyor unless otherwise noted, but may not reflect actual field measurements. The dimensions and configuration of A &amp;T lots are</li> </ul>		ivision of lots application with the Office of Tax & Revenue; and boundaries as shown on this plat, or to the proposed construction shall obtain an updated plat from the Office of the Surveyor on posed construction and which I will then submit to the Office of the pproval prior to permit issuance. yor will be valid for a period of two years from the date of issuance. errors in my depiction on this plat will subject any permit or nce on this plat to enforcement, including revocation under Sections ode (Title 12A of the DCMR) as well as prosecution and penalties
	Signature:	Date:
	Printed Name:	Relationship to Lot Owner:
Surveyor, D.C.	If a registered design professional, pro-	vide license number and include stamp below.

## D STREET, S.E.







ALLEY Ľ